ST. TAMMANY PARISH COUNCIL

RESOLUTION

RESOLUTION COUNCIL SERIES NO: C-3190

COUNCIL SPONSOR: GOULD/DAVIS PROVIDED BY: CAO

RESOLUTION TO **CONCUR/NOT CONCUR** WITH THE CITY OF SLIDELL ANNEXATION AND REZONING OF 2.3299 ACRES OF LAND MORE OR LESS, FROM PARISH HC-2 (HIGHWAY COMMERCIAL DISTRICT) TO CITY OF SLIDELL C-4 (HIGHWAY COMMERCIAL DISTRICT) WHICH PROPERTY IS LOCATED IN SECTION 7, TOWNSHIP 9 SOUTH, RANGE 15 EAST, WITH MUNICIPAL ADDRESS OF 58445 PEARL ACRES ROAD, SLIDELL, ST TAMMANY PARISH, LOUISIANA. (WARD 8, DISTRICT 13)

WHEREAS, the City of Slidell is contemplating annexation of 2.3299 acres of land more or less, owned by K & A Holdings, LLC, and located in Section 7, Township 9 South, Range 15 East, with municipal address of 58445 Pearl Acres Road, Slidell, St. Tammany Parish, Louisiana, Ward 8, District 13 (see attachments for complete description); and

WHEREAS, the property requires rezoning from Parish HC-2 (Highway Commercial District) to City of Slidell C-4 (Highway Commercial District) is **not** an intensification of zoning; and

WHEREAS, the property **is** developed and the proposed annexation **would** result in a split of the sales tax revenues, all sales tax revenue accrues to the City/Town/Village/Parish, as per the Sales Tax Enhancement Plan for the Parish and the City of Slidell, Ordinance C.S. No. 06-1413 adopted by the Parish Council on October 5, 2006 and providing for the annexation of property in Sales Tax District # 3 by the City of Slidell.


THE PARISH OF ST. TAMMANY HEREBY RESOLVES to **Concur/Not Concur** with the City of Slidell annexation and rezoning of 2.3299 acres of land more or less, located in Section 7, Township 9 South, Range 15 East, with municipal address of 58445 Pearl acres road, Slidell, St. Tammany Parish, Louisiana, from Parish HC-2 (Highway Commercial District) to City of Slidell C-4 (Highway Commercial District) in accordance with the provisions of the Sales Tax Enhancement Plan.

BE IT FURTHER RESOLVED that should this property be annexed, the St. Tammany Parish Engineering Department will cooperate with the City of Slidell in the review of development proposals utilizing the applicable Parish or City Drainage Regulations, whichever is more restrictive, and in compliance with the provisions of the Sales Tax Enhancement Plan.

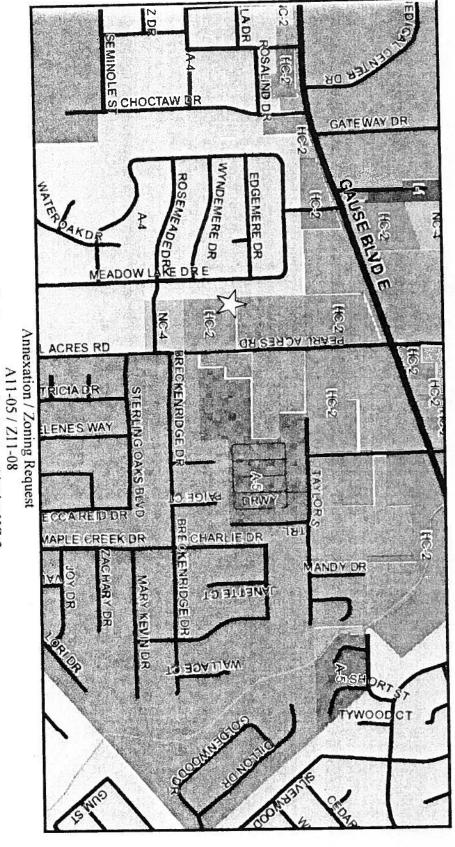
BE IT FURTHER RESOLVED that should this property be annexed, the St. Tammany Parish Engineering Department will cooperate with the City of Slidell in the review of development proposals utilizing the applicable Parish or City Traffic Impact Regulations, whichever is more restrictive, and in compliance with the provisions of the Sales Tax Enhancement Plan.

[REMAINDER OF PAGE INTENTIONALLY LEFT BLANK]

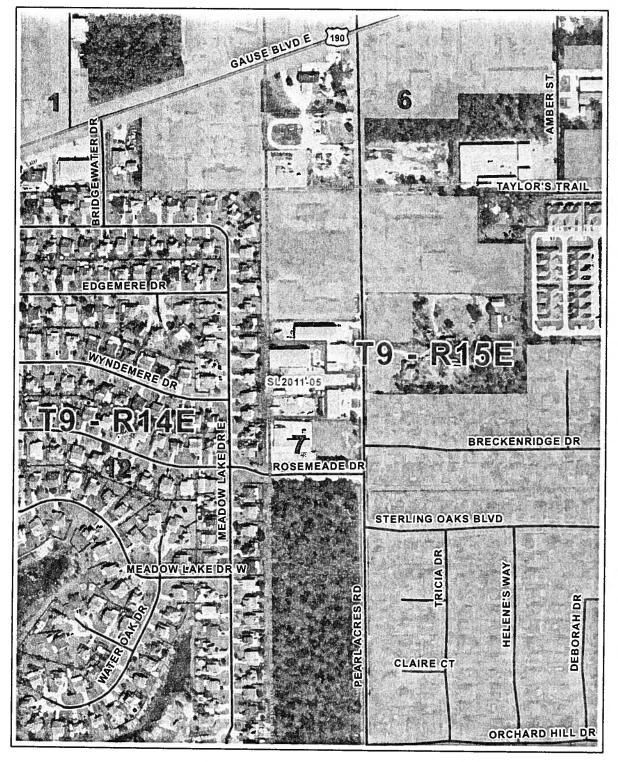
THIS RESOLUTION HAVING BEEN S AS FOLLOWS:	SUBMITTED TO A VOTE, THE VOTE THEREON WAS
MOVED FOR ADOPTION BY: SEC	ONDED BY:
YEAS:	
NAYS:	
ABSTAIN:	
ABSENT:	
	ADOPTED ON THE <u>12</u> DAY OF <u>JANUARY</u> , 2012, SH COUNCIL, A QUORUM OF THE MEMBERS BEING
	MARTIN W. GOULD, JR., COUNCIL CHAIRMAN
ATTEST:	
THERESA L. FORD, COUNCIL CLERK	



Annexation / Zoning Request (boundaries approximate) A11-05 / Z11-08 City of Slidell Adjacent Zoning Districts 2.3 acres



St. Tammany Parish Zoning District HC-2
2.3 acres



Slidell Annexation SL2011-05

This map was produced by St. Tammany Pansh Information Services.

Note: This map is for planning purposes only. It is not a legally recorded plan, survey, official tax map or engineering schematic, and it is not intended to be used as such.

Map layers were created from different sources at different scales, and the actual or relative geographic position of any feature is only as accurate as the source information.

Copyright (c) 2011. St. Tammany Pansh, Louisiana. All rights Reserved.

All fights Reserved.

Imagery Source: This imagery was provided by the Regional Planning Commission for Jefferson, Orleans, Plaquemines, St. Bernard and St. Tammany Parishes (RPC), the United States Geological Survey (USGS) and the New Orleans Region Urban Area Security Initiative (UASI).

Reproduction and distribution of the data is prohibited without consent of the Executive Director of the RPC. The RPC, USGS and New Orleans UASI are not responsible for any errors arising from any use of alterations made to the data.

Under no circumstance is resale or distribution of the data permitted.

Streams

Streets

- Major Roads

Sections

Township/Range

SL2011-05

Slidell



St. Tammany Parish Government P.O. Box 628 Covington, LA 70434

Kevin C. Davis, President

City:	Slidell	City Case No: proce	essing: GIS Staff R	eference SL2011-05	- Andrews Control
tification Date:	7/20/2011 (1.3) K & A Holdings, LLC	Dead Line 8/15/2011	Priority 1 Ward 8	ouncd District: 13	Мар
Location:	2.3299 acres in Section 7 Range 15 East, with mun Pearl Acres Road, Slidell, Louisiana	icipal address of 58445	Parish Zoning HC-2 Highwa City Zoning: C-4 Highwa Subdivision:		
	: developed		Developed Population:	Intensification Concur	w/ City
	: 2.3299 acres : Sect 7, T-9-5, R-15-E		Annex Status: processing		
Ordinance:	ity Actions	ity Date:	Council A	Council Date:	16.2 A 172.03

ab Address of Overland deliver by

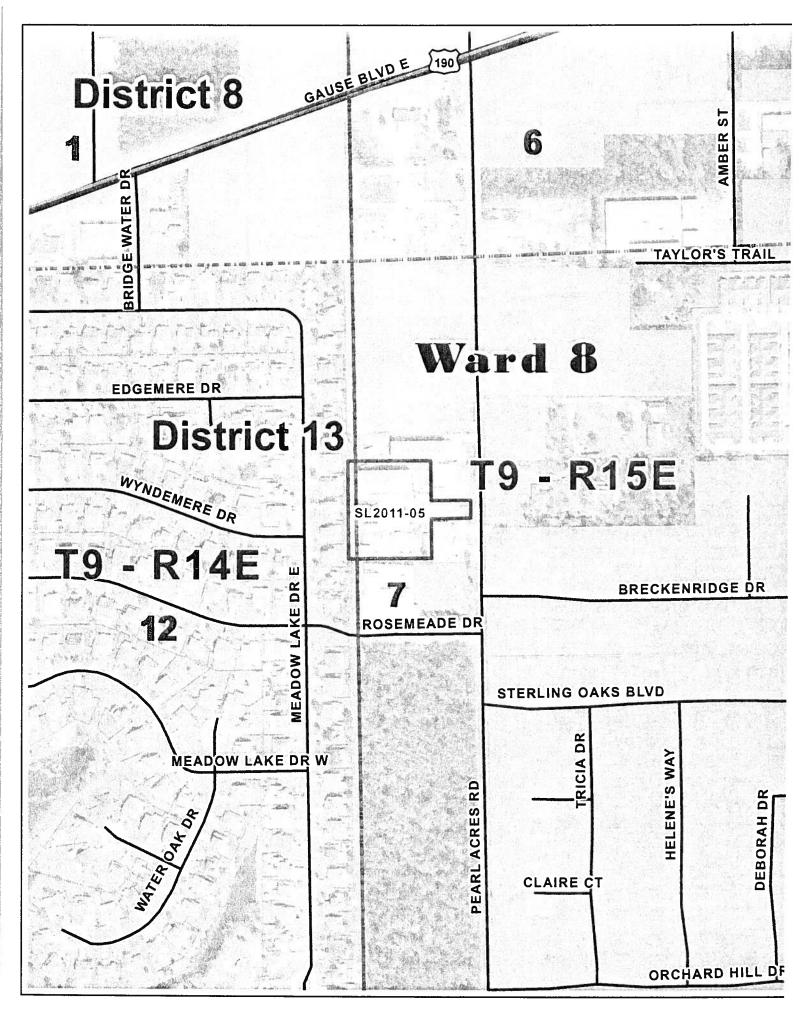
A SHAPE

series advers the little

SL2011-05 Department Notes:

man and the state of the state

Date	Departmen	t Originator	Note
8/1/2011 8:46 AM	Engineering	D Zechenell	The proposed annexation site is located in an easily impacted drainage area. Any expansion of the existing site should have special consideration paid to this fact and have an adequate drainage plan developed and implemented for this expansion. The Dept. of Engineering has no issues with this annexation provided the noted concerns will be addressed and all St. Tammany Parish Traffic and Drainage Ordinances are followed.
8/1/2011 3:51 PM	Planning	S Fontenot	The proposal DOES NOT comply with the Louisiana Revised Statutes relative to annexation as the property is not contiguous with the City of Slidell.
8/2/2011 3:37 PM	ENV	T Brown	No DES issues
8/3/2011 10:55 AM	PW	J Lobrano	No PW issues



Slidell Annexation SL2011-05

This map was produced by St. Tammany Parish Information Services.

Note: This map is for planning purposes only. It is not a legally recorded plan, survey, official tax map or engineering schematic, and it is not intended to

be used as such.

Map layers were created from different sources at different scales, and the actual or relative geographic position of any feature is only as accurate as the

source information. Copyright (c) 2011. St. Tammany Parish, Louisiana. All rights Reserved.

Imagery Source: This imagery was provided by the Regional Planning Commission for Jefferson, Orleans, Plaquemines, St. Bernard and St. Tammany Parishes (RPC), the United States Geological Survey (USGS) and the New Orleans Region Urban Area Security Initiative (UASI)

Initiative (UASI).
Reproduction and distribution of the data is prohibited without consent of the Executive Director of the RPC.
The RPC, USGS and New Orleans UASI are not responsible for any errors arising from any use of alterations made to the data.

Under no circumstance is resale or distribution of the data nermitted

Streams Streets Major Roads Council Districts

Wards

SL2011-05 Slidell

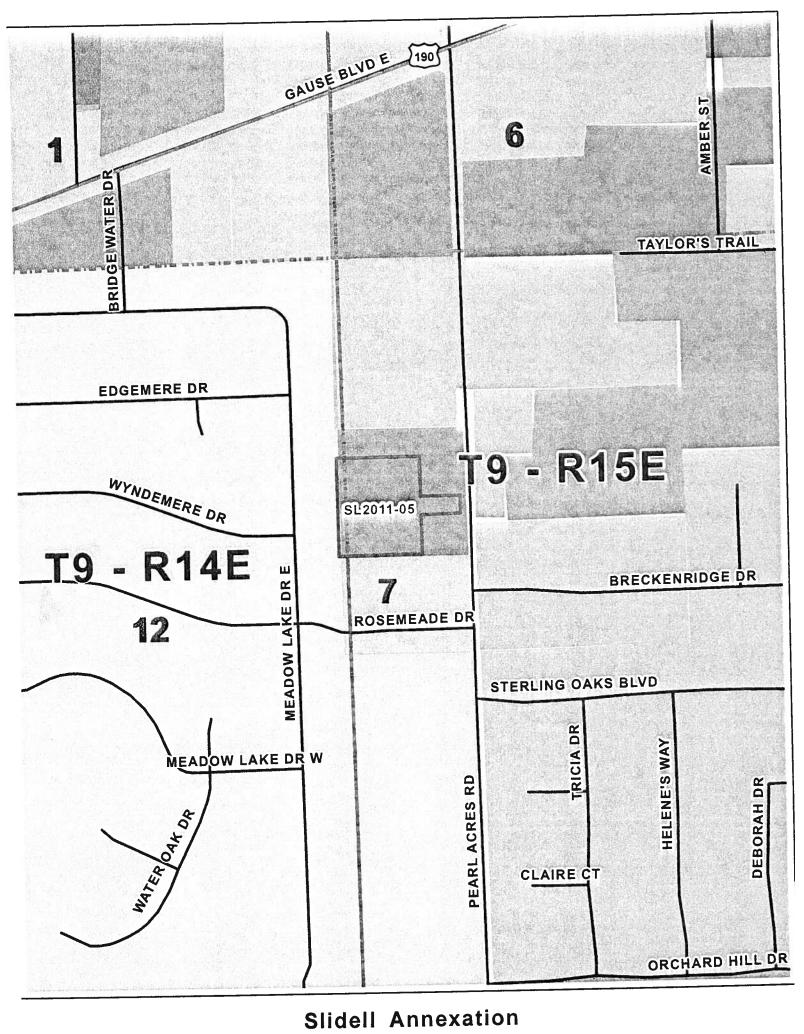
! Sections Township/Range

Feet

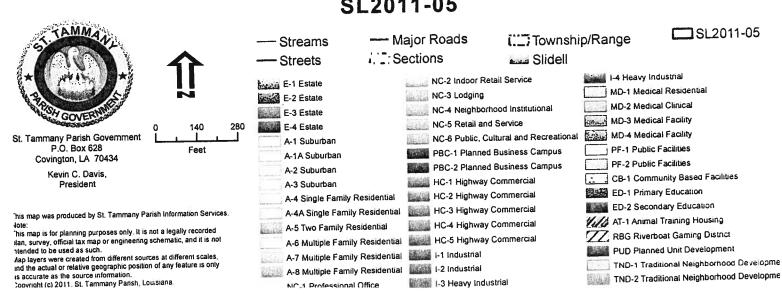


St. Tammany Parish Government P.O. Box 628 Covington, LA 70434

Kevin C. Davis, President



SL2011-05



Annexation package checklist:

Annexation <u>SL2011-05</u> CAO due <u>8/15/2011</u> Council <u>9/1/2011</u>

<u>CAO Packet</u>	Ordinance system
Ework time stamp document \checkmark	
Annexation Request	
(Should include; owner request,	
property description, survey, etc.)	
Resolution	
Zoning map	
Enhancement map	
Aerial map	
District/ ward map	
Ework form	
Ework notes	
Agenda memo	
Files Placed on admin	
Ework – CAO notification	
Forward Resolution to MS	
Ordinance/ Resolution System:	
Resolution	
All files attached	
· · · · · · · · · · · · · · · · · · ·	

Y:\CI Data Common\Rthompson\templates\Annexation package checklist.doc



St. Tammany Parish

P. O. Box 628
Covington, LA 70434

Parish President

Kevin Davis

Phone: (985) 898-2865 Fax: (985) 898-5238

e-mail: rthompson@stpgov.org

August 1, 2011

Please be advised that we have received the Annexation Request listed below.

City of Slidell, submitted this annexation request on 7/20/2011 2:04:36 PM. The parish reference number is SL2011-05.

RECEIVED

PLANNING DEPARTMENT

TARA INGRAM-HUNTER Director

250 Bouscaren Street, Suite 203 • Slidell, Louisiana 70458 P.O. Box 828 • Slidell, Louisiana 70459-0828 Telephone (985) 646-4320 • Fax (985) 646-4356

FREDDY DRENNAN Мауот

July 18, 2011

Mr. Robert K. Thompson, Special Revenue Manager St. Tammany Parish Government Finance Department 21490 Koop Drive Mandeville, Louisiana 70471

CERTIFIED MAIL RETURN RECEIPT REQUESTED NO.: 7010 1060 0000 8364 0365

A11-05/Z11-08: Annexation request by K & A Holdings, LLC, through Eddie Reso, President, of property identified as 2.3299 acres in Section 7, Township 9 South, Range 15 East, with municipal address of 58445 Pearl Acres Road, into the City of Slidell corporate limits, with parallel zoning change from HC-2 (Parish Highway Commercial) to C-4 (City Highway Commercial).

Dear Mr. Sevante:

This is to advise you that the Slidell Planning and Zoning Commissions will introduce the above request on July 25, 2011 to consider a Petition for Annexation by K&A Holdings, LLC, through Eddie Reso, President, for the above referenced property for the purpose of connection to City utilities. The public hearing will be held on Monday, August 15, 2011 at 7:00 p.m. in the Slidell City Council Chambers located at 2045 Second Street, Third Floor. Final action on the Petition for Annexation and Zoning will not take place by the Slidell City Council until after the public hearing of the Slidell Planning and Zoning Commissions.

If you have any comments or questions regarding this annexation, please do not hesitate to contact the City Planning Department at (985) 646-4320.

Sincerely,

Theresa B. Alexander, Secretary

Slidell Planning and Zoning Commissions

Enclosures

Cc: Mr. Eddie Reso (w/o encl)

Freddy Drennan, Mayor (w/o encl) City of Slidell City Council (w/encl)

Tara Ingram-Hunter, Director of Planning (w/o encl)

/tha

CITY OF SLIDELL PETITION FOR ANNEXATION

rellik	IN FUR ANNEXATION	A* 1 1
Planning and Zoning Commissions City of Slidell, Parish of St. Tammany State of Louisiana	DATE:	6-17-11
According to the attached certificate Louisiana, and according to our in residing in the area to be annexed. In Covington at (985) 809-5500.	of the Registrar of Voters for the formation and belief, there are o obtain this information call the l	Parish of St. Tammany, registered voters Registrar of Voters office
2) The property owners of this area are:	(nlease print clearly).	
	II INC ADDDDGG	
Edwin L. Resu, President	TILING ADDRESS	TELEPHONE NO. 985-6470914
KEA Noldings, LLC 58	445 PEARL AGIS RU	985 640-0144
	DEU, LA 70461	<u> </u>
There are:	esident property owners	
/3) I/we do hereby certify that the under	on-Resident property owners	
A copy of the Act of Sale/Deed mus scale of no smaller that I" equals 100 all property proposed for annexation.	showing the location, measuren	nents, and ownership of
The legal description of the property boundaries can be defined with certain	to be annexed must be attached ty and precision	so that the new City
5) If the petitioner(s) is/are a corporation a copy of the resolution authorizing annexation. If a couple, both husband	, partnership or other entity, the p	etitioner(s) must attach orizing the petition for
 Petitioner(s) desire to have the prope Slidell, St. Tammany Parish, Louisiana 	rty on donath 1 .	annexed to the City of
, , , , , , , , , , , , , , , , , , , ,	•	
7) A copy of the last paid tax statement m 8) Original Certificate of Assessor certificate of Assessor's office should be attached when submitting for telephone number is (985) 809-8180 if	ing ownership and assessed value. A copy of last tax statement a	ation of property must
telephone number is (985) 809-8180 if *Petitioner, by signature below, acknowledges of connection to City utilities.		
The undersigned petitioner(s), after being allegations and statements of fact are true are	; duly sworn, did deposed as d correct.	nd say that all the
	PETITIONER(S) / OWNER(S)	OF RECORD:
	Edwal I To Signature	Date 6-17-11
28	Signature	Date
	Signature	Date
•	Signature	Date
SWORN TO AND SUBSCRIBED befo	re me this S day of J N	, 201/.
	NOTARY PUBL R. ben	Herdresin 677g

CITY OF SLIDELL PETITION TO CHANGE ZONING DISTRICT CLASSIFICATION

City	nning and Zo of Slidell, Pa e of Louisiana	ning Commission rish of St. Tammany		DATE:)-//	
Petit here	Petition is hereby made to the City of Slidell, Louisiana, to change the zoning classification of hereinafter described property.					
(INS	STRUCTION	S: Please print all inform	ation clearly.)			
1)	LOCATION OF PROPERTY: The property petitioned for zoning/rezoning is bounded by the following streets: S8445 Pearl Acres Rd					
	Sea	fied by Lot, Square/Block, a 2.3 299 Acre 7 Townsh	S Parcel of VIP 9 Rance	Land 55	TAMM AN	
	NOIE: II	the property does not hat parate sheet giving descript	ve Lot, Square/Block	and Subdivision Nom-	e, attach a	
2)	TOTAL N	JMBER OF ACRES or par	t thereof: 2	. 3	· · · · · · · · · · · · · · · · · · ·	
3)	The reasons	s for requesting the zoning (change are as follows:	Jer		
9 4)	ownership ozoning/rezo	he ACT OF SALE/DEED TO SCALE no smaller that of all property proposed in ning can be defined with ce	in 1" = 100° showing for a change in zoning retainty and precision.	the location, measureng classification, so that	nents, and t the new	
5)	COL 1 OF	oner(s) is/are a corporation, THE RESOLUTION A ZING THE PETITION F tion.	UTHORIZING THE	DETITIONED TO C	LON .	
6)	afore describ	ng list of owners or authoringe of classification is recorded property be changed —	luested hereby petition	more of the area of the the zoning classification	e land in on of the	
	FROM: _	HC-2 Existing classification)	TO:	C-4		
		Existing classification)	(Prop	oosed classification)		
_	nature	Printed Name	Mailing Address	Phone #	% Land Owned	
1050 Z	New	Edwin L. Res	S8445 Peorl	985 6497233	1001.	
	·					
are the respect petition zoning that the	e owners of a tive signatur ners are the change is re ey are duly q	undersigned authority, per full age and majority, wall that certain lot, piece, ses, and that they know owners of at least fifty per equested, and that their simulations and the sequested of the sequested of the sequested.	or parcel of land loc of their own person recent of the area herei gnatures were execut	th to me, NOTARY, the ted as set forth besing the howledge that the inabove described for ed freely and voluntary, 20_/	hat they de their e above which a rily and	
				6719	1	



Patricia Schwarz Core

Certified Louisiana Assessor

St. Tammany Parish Justice Center 701 North Columbia Street Covington, Louisiana 70433

CERTIFICATE OF OWNERSHIP AND ASSESSED VALUATION

I, the undersigned Assessor of the Parish of St. Tammany, State of Louisiana, do hereby certify that according to the assessment rolls maintained by the Assessor's Office, the following are the current owners of the following described property, to-wit:

2010 Tax Roll - Assessment Number 131-117-8326

OWNERS: K & A Holdings

114 Valiant Lane

Slidell, Louisiana 70458

PROPERTY DESCRIPTION:

2010 TAX ROLL

2.3299 ACS M/L in Sec 7 9 15 Inst No.914517 Inst No. 1279684

I do further certify that the assessed valuation of the above described tract is as follows:

2010 VALUATION:

Land

Improvements

TOTAL ASSESSED VALUATION



In faith whereof, witness my official signature and the impress of my official seal, at

Covington, Louisiana this the 21st of June, 2011.

PATRICIA SCHWARZ CORE (

Certified Louisiana Assessor

CLA,CRB,CRS,GRI

Covington (985) 809-8180 Ptidoll (985) 646-1990 Fax (985) 809-8190

Member International Association of Assessing Officers

E-mail: pcore@stassessor.org Website: stassessor.org

Page 1 USER:Debbie

0.00

08SR

X31

Assessor Patricia Schwarz Core, CLA St. Tammany Parish Property Owner's Parcel Report

NOTE: This HISTORICAL Data is For TAX YEAR: 2010

Parcel # 131-117-8326

Name K & A HOLDINGS

C/0

Addr 114 VALIANT LANE

City SLIDELL, LA 70458

Prior Owner RESO, EDWIN L

Phys Address 58445 PEARL ACRES ROAD

City Mills Parish Mills

Ward

Subdivision

NON SUBDIV - DISTRICT 31

--COMMERCIAL--1

Total Assessed Value

Land

Improvements

Est. City

Est. Parish

Estimated Tax

37223 SUBURBAN

Description Value

Spcl 106

Fire Dist. 1 Parcel Fee

----- property description

2.3299 ACS M/L IN SEC 7 9 15 INST NO 914517 INST NO 1279684

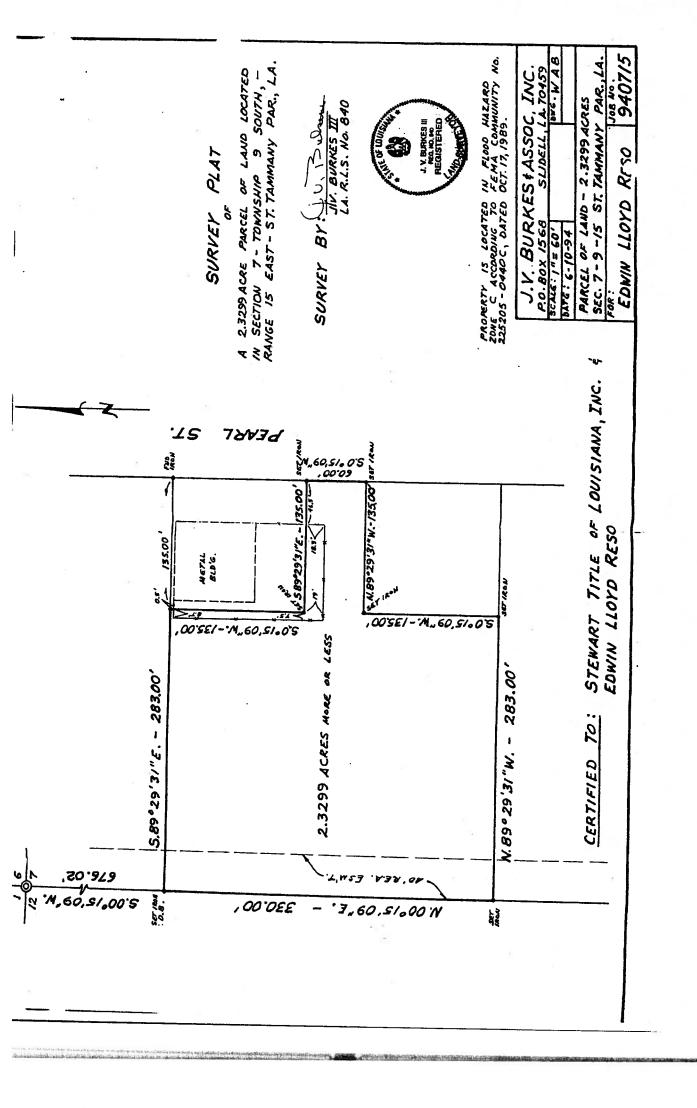
K & A HOLDINGS, LLC AUTHORIZATION RESOLUTION

K & A Holdings, LLC is referred to in this document as "LLC". I, Edwin L. Reso, certify that I am the President or Designated Member of the above named LLC, organized under the laws of Louisiana, Federal Tax ID# of 72-149-3600, engaged in business under the trade name of K & A Holdings, LLC. Edwin L. Reso, is authorized to petition the City of Slidell, for Annexation of the property owned by LLC, located at 58445 Pearl Acres Road, into the City of Slidell.

Signed:

Edwin L. Reso, President K & A Holdings, LLC

Date



CONTRIBUTION OF INTEREST IN EXCHANGE FOR LLC INTEREST

UNITED STATES OF AMERICA

BY: EDWIN L. RESO

STATE OF LOUISIANA

TO: K & A HOLDINGS, L.L.C.

PARISH OF JEFFERSON

BE IT KNOWN on this 12th day of December, 2001

BEFORE ME, Irl R. Silverstein, the undersigned Notary Public, duly commissioned and qualified in the Parish and State aforesaid and in the presence of the undersigned competent witnesses.

PERSONALLY CAME AND APPEARED:

EDWIN L. RESO, a person of the full age of majority domiciled in the Parish of St. Tammany, State of Louisiana; AND

K & A HOLDINGS, L.L.C., a Louisiana Limited Liability Company domiciled in St. Tammany Parish, Louisiana, appearing through its manger, EDWIN L. RESO;

each of whom after being duly sworn by me did declare that they do by the presents make an exchange of property on the express terms and conditions hereinafter set forth as follows to wit:

For and in consideration of the transfer to him as hereinafter set forth EDWIN L. RESO does hereby grant, bargain, assign, set over, transfer and deliver with all legal warranties and with full substitution and subrogation in and to all the rights and actions of warranty which he has or may have against all preceding owners and vendors unto K & A HOLDINGS, L.L.C., the following described property to wit:

That portion of ground located in Sec.7, T9S, R15E, St. Tammany Parish, LA as more fully described on Exhibit "A" attached hereto and made a part hereof. Said property bearing Municipal No. 58445 Pearl Acres Rd., Slidell, LA

And now for and in consideration of the transfer to it as aforesaid, K & A HOLDINGS, L.L.C.. does hereby grant, bargain, assign, set over, transfer and deliver with all legal warranties and with full substitution and subrogation in and to all the rights and actions of warranty which it has or may have against all preceding owners and vendors unto EDWIN L. RESO, the following to wit:

The total membership interest in the capital and profits of K & A

....

BIHIBIT "A"

PROPERTY DESCRIPTION:

THAT CERTAIN LOT OR PARCEL OF GROUND, together with all the buildings and improvements thereon and all the rights, ways, privileges, servitudes, appurtenances and advantages thereunto belonging or in anywise appertaining, situated in the PARISH OF ST. TANMANY, State of Louisiana, in Section 7, Township 9 South, Range 15 East, being more fully described as follows:

From the Section corner common to Sections 1 and 12, Township 9
South, Range 14 East and Sections 6 and 7, Township 9 South,
Range 15 East, go South 00 degrees 15 minutes 9 seconds West
676.02 feet (actual) South 00 degrees 01 minute, 40 seconds West
676.03 feet (title) to the point of beginning; thence continue
South 00 degrees 15 minutes 09 seconds West 330.0 feet (actual)
South 00 degrees 01 minutes 40 seconds West (title) to an iron
rod; thence South 89 degrees 29 minutes 31 seconds East 283 feet
(actual) South 89 degrees 43 minutes East (title) to an iron
rod; thence North 0 degrees 15 minutes 09 seconds East 135.00
feet (actual) North 00 degrees 01 minutes 40 seconds East
(title) to an iron rod; thence go South 89 degrees 29 minutes 31
seconds East 135 feet (actual) South 89 degrees 29 minutes East
(title) to the Westerly right of way line of PEARL STREET;
thence go North 0 degrees 15 minutes 9 seconds East 60.00 feet
(actual) North 0 degrees 15 minutes 9 seconds East (title) to an
iron rod; thence North 89 degrees 29 minutes 31 seconds West a
distance of 135.00 feet (actual) North 89 degrees 43 minutes
West (title) to an iron rod; thence North 80 degrees 15 minutes
09 seconds East 135.00 feet (actual) North 81 degrees 29 minutes
31 seconds West a distance of 283.00 feet (actual) North 89
degrees 43 minutes West (title) to the Point of beginning.
Containing in all 2.3299 acres (more or less) actual 2.330 acres

Containing in all 2.3299 acres (more or less) actual 2.330 acres (title)

All in accordance with a plan of survey by J. V. Burkes & Associates, Inc., dated December, 21, 1994, a copy of which is annexed hereto and made a part hereof.

Being the same property acquired by Edwin L. Reso from Joseph Bernard Taylor by an Act before Martha Baldwin, N.P., dated July 14, 1994, registered in CIM 914517.

HARITAL STATUS:

EDWIN L. RESO, a person of the full age of majority and a resident of the Parish of St. Tammany, State of Louisiana, who declared under oath to me, Notary, that he has been married but once and then MERRIE CLEMENT with whom he is presently living and residing and from whom he is separate in property pursuant to a Marriage Contract dated Hovember 2, 1990 which is recorded in the Parish of St. Tammany in CIM , his present mailing address is 114 Valiant Lane, Slidell, Louisiana 70458;

This contribution to K & A HOLDINGS, L.L.C. is made and mutually delivered and accepted by the parties hereto.

It is further agreed and understood that K & A HOLDINGS, L.LC., takes said property subject to the Collateral Mortgage dated Dec. 12, 2001 by Edwin L. Reso, and thereafter the properties exchanged and contributed herein are equal in value.

Further, it is understood and declared that the contribution of the partnership interest in exchange for the LLC membership interest is a tax free contribution of property under Section 721 of the Internal Revenue Code of 1986.

TO HAVE AND TO HOLD the above described properties unto said parties respectively the one exchange unto the other their accessors and assigns forever.

THUS DONE RENDERED AND SIGNED in Jefferson, Louisiana in present of the undersigned competent witnesses who unto sign their names together with said appearers and me, Notary, after reading of the whole.

WITNESSES:

K & A HOLDINGS, L.L.C.

FOWINI PECO

EDWIN L. RESC

IRL R. SILVERSTEIN, NOTARY PUBLIC

CASH SALE

UNITED STATES OF AMERICA

BY: GLORIA NORKO, WIFE OF/AND GEORGE JOSEPH BUISSON, JR.

STATE OF LOUISIANA

TO: EDWIN L. RESO

PARISH OF CRLEANS

BE IT KNOWN, that on this 6th day of March, 1992, BEFORE the undersigned Notary Public, and in the presence of the witnesses hereinafter named and undersigned;

PERSONALLY CAME AND APPEARED:

GIORIA NORKO. WIFE OF/AND GEORGE JOSEPH RUISGON. JR., both persons of the full age of majority and residents of the Parish of Jefferson, State of Louisiana, who declared that George Joseph Buisson, Jr. has been married twice, first to Verlina Hans from whom he was divorced in Orleans parish on January 7, 1972, and secondly to Gloria Norko Buisson with whom he is living and residing and who further declared that his Social Security No. is and Gloria Norko Buisson declared that she has been married twice, first to Rene Garcia from whom she was divorced in St. Bernard Parish on 7/2/71 and secondly to George Joseph Buisson, Jr. with whom she is living and residing and who further declared that her Social Security No. 1

(hereinafter called "Seller");

who declared that Seller does by these presents grant, bargain, sell, convey, transfer, assign, setover, abandon and deliver, with all legal warranties and with full substitution and subrogation in and to all the rights and actions of warranty which Seller has or may have against all preceding owners and vendors,

EDWIN L. RESO, a person of the full age of majority and resident of the Parish of Jefferson, State of Louisiana, who declared that he has been married but once and then to Merrie Clement Reso with whom he is living and residing and from whom he is separate in property by virtue of a Marriage Contract dated November 2, 1990 and recorded under Instrument No. 9049030 in the Jefferson Parish Mortgage records; and that his Social Security No. is

(hereinafter called "Purchaser");

here present, accepting and purchasing for himself, his heirs, successors and assigns, and acknowledging due delivery and possession thereof, all and singular the following described property, to-wit:

ALL THAT CERTAIN LOT OR PARCEL OF LAND, together with all buildings and improvements thereon, situated in the PARISH OF ST. TAMMANY, STATE OF LOUISIANA, and being more fully described as follows, to-wit:

LOT 414, 1 LOUISIANA. EDEN ISLES SUBDIVISION, UNIT FOUR, ST. TAMMANY PARISH,

Being the same property acquired by Seller from Etiennette Andrieu, wife of/and Leroy P. Broom on November 5, 1980, by act before Denise D. Lindsey, Notary Public, and recorded in the St. Tammany Parish Conveyance Records.

THIS ACT IS MADE AND ACCEPTED SUBJECT TO THE FOLLOWING:

All matters arising out of the fact that canals or waterways forming a part of the property may be navigable waters.

- Any and all mineral rights which may exist in reference to the property.
- The rights of the St. Tammany Drainage District No. 2 to impose and collect an annual Drainage District Maintenance Tax on the property.
- 5. The restrictive covenants for Eden Isles Unit 4 which are recorded in COB 610, folio 248; COB 630, folio 179; COB 659, folio 180; COB 660, folio 353; COB 704, folio 407; COB 707, folio 28; COB 719, folio 454; COB 978, folio 413 of the Conveyance Records of St. Tammany Parish.
- The restrictive covenants as shown on plan of subdivision recorded in Map File 1349-A.
- The ten-foot servitude across the front of the lot as shown on plan of subdivision recorded in Map File 1349-A.
- The waterway servitude across the rear of the lot as shown on plan of subdivision recorded in Map File 1349-A.
- The ten-foot servitude across the front of the lot in favor of Central Louisiana Electric Company dated March 21, 1974 and recorded in COB 726, folio 814.
- 10. The lot is subject to the dedication of canals, waterways, and levees by Ernest M. Loeb, III & Associates dated January 3, 1969 and recorded in COB 521, folio 81. This act grants rights of ingress and egress for the purpose of maintaining the canals, waterways, and levees.
- 11. The sideline servitude along the sideline adjacent to Lot 413 as shown on plan of subdivision recorded in Map File 1349-A.

To have and to hold the above described property unto the said $\,$ purchaser, his heirs, successors and assigns forever.

This sale is made and accepted for and in consideration of the price and sum of all cash, which the said purchaser has well and truly paid, in ready and current money to the said Vendor who hereby acknowledges the receipt thereof and grants full acquittance and discharge therefor.

All State and City taxes up to and including the taxes due and exigible in 1991 are paid as per tax researches annexed. 1992 taxes have been prorated and payment is assumed by Purchaser.

By reference to the certificate of the Register of Conveyances and Recorder of Mortgages in and for the Parish of St. Tammany annexed hereto, it does not appear that said property has been heretofore alienated by the Seller or that it is subject to any encumbrance whatever.

The parties to this act are aware of the fact that the Mortgage, Conveyance and Paving Ordinance certificates herein referred to are open, being not yet dated or signed, and relieve and release me, Notary, from all responsibility and liability in connection therewith.

NOW COMES AND INTERVENES, Merrie Clument Reso, who joins in this act of purchase for the purpose of acknowledging that her husband, Edwin L. Reso, is purchasing the above described property with his separate and paraphernal funds, under his separate administration and control and that she has no interest of any nature or kind in the above described property, said property constituting the separate of her husband.

both competent witnesses, who hereunto sign their names with the said appearers, and me, Notary, after reading of the whole.

WITNESSES:

SL2011-05

The City of Slidell
PLANNING DEPARTMENT

JUL 2 0 2011

TARA INGRAM-HUNTER

INGRAM-HUNTER
Director

250 Bouscaren Street, Suite 203 • Slidell, Louisiana 70458 P.O. Box 828 • Slidell, Louisiana 70459-0828 Telephone (985) 646-4320 • Fax (985) 646-4356

FREDDY DRENNAN Mayor

July 18, 2011

Mr. Robert K. Thompson, Special Revenue Manager St. Tammany Parish Government Finance Department 21490 Koop Drive Mandeville, Louisiana 70471 CERTIFIED MAIL
RETURN RECEIPT REQUESTED
NO.: 7010 1060 0000 8364 0365

RE: A11-05/Z11-08: Annexation request by K & A Holdings, LLC, through Eddie Reso, President, of property identified as 2.3299 acres in Section 7, Township 9 South, Range 15 East, with municipal address of 58445 Pearl Acres Road, into the City of Slidell corporate limits, with parallel zoning change from HC-2 (Parish Highway Commercial) to C-4 (City Highway Commercial).

Dear Mr. Sevante:

This is to advise you that the Slidell Planning and Zoning Commissions will introduce the above request on July 25, 2011 to consider a Petition for Annexation by K&A Holdings, LLC, through Eddie Reso, President, for the above referenced property for the purpose of connection to City utilities. The public hearing will be held on Monday, August 15, 2011 at 7:00 p.m. in the Slidell City Council Chambers located at 2045 Second Street, Third Floor. Final action on the Petition for Annexation and Zoning will not take place by the Slidell City Council until after the public hearing of the Slidell Planning and Zoning Commissions.

If you have any comments or questions regarding this annexation, please do not hesitate to contact the City Planning Department at (985) 646-4320.

Sincerely,

Theresa B. Alexander, Secretary

Slidell Planning and Zoning Commissions

Enclosures

Cc:

Mr. Eddie Reso (w/o encl)

Freddy Drennan, Mayor (w/o encl) City of Slidell City Council (w/encl)

Tara Ingram-Hunter, Director of Planning (w/o encl)

/tba

CITY OF SLIDELL PETITION FOR ANNEXATION

		PETITION	FOR ANNEXATION	ON	101	
	City o	ning and Zoning Commissions of Slidell, Parish of St. Tammany of Louisiana		DATE:	6-11-11	-
0	1)	According to the attached certificate of Louisiana, and according to our inforesiding in the area to be annexed. To in Covington at (985) 809-5500.	ormation and belief	thara ora		
	2)	The property owners of this area are: (please print clearly):			
*	Edu	**	LING ADDRESS	T	ELEPHONE NO. 955-6130	914
٠,,.	11 0/	1 110101/AND JACC 58 1	145 PEARL A	CRES KI)	185 640-01	144
-			DELL LA TO	<u> </u>		-
			sident property own n-Resident property			
2	3)					
<i>y</i>	-,	I/we do hereby certify that the undersigned A copy of the Act of Sale/Deed must scale of no smaller that I" equals 100' all property proposed for annexation.	be attached. Attach showing the location	a plat of surv	ev or a man drawn to	
/	4)	The legal description of the property boundaries can be defined with certaint,	to be annexed must	be attached	so that the new City	
	5)	If the petitioner(s) is/are a corporation, a copy of the resolution authorizing annexation. If a couple, both husband a	the petitioner to sign	n and authori	titioner(s) must attach izing the petition for	
(6)	Petitioner(s) desire to have the propert Slidell, St. Tammany Parish, Louisiana.	ty as described in na		nnexed to the City of	
<i>'</i>	7)	A copy of the last paid tax statement mu	ist be submitted with	this petition t	Or annexation	
/ 8	8)	Original Certificate of Assessor certifying be completed by the Assessor's office. should be attached when submitting for telephone number is (985) 809-8180 if y	ing ownership and as A copy of last tax on to the Assessor's	ssessed valuates	tion of property must	
-	Petitic	oner, by signature below, acknowledg connection to City utilities.	es that they have be	en informed	as to the estimated	
		ndersigned petitioner(s), after being	duly sworn did	danasad a-	d 11 . 11 . 1	
a	llegati	ons and statements of fact are true an	d correct.	nehosen au	d say that all the	
			PETITIONER(S)/	OWNER(S)	OF RECORD:	
			Educal Signature	Z Jo	Date 6-17	-//
			Signature		Date	
			Signature		Date	
			Signature		Date	
	S	SWORN TO AND SUBSCRIBED befo		7~ (, 20 1/.	
			l l	Public Ruber	t Hevilacs	in 6779

CITY OF SLIDELL PETITION TO CHANGE ZONING DISTRICT CLASSIFICATION DATE:

Cit		ing Commission sh of St. Tammany	D	ATE: <u>6-//</u>	<u>- //</u>
Pet her	ition is hereby einafter describe	made to the City of Slid d property.	lell, Louisiana, to char	nge the zoning classif	ication of
(IN	STRUCTIONS	: Please print all informa	tion clearly.)		
1)	1) LOCATION OF PROPERTY: The property petitioned for zoning/rezoning is bounded by the following streets: SY 15 Rec Acres Red				
	Sez.	ed by Lot, Square/Block, an 2-329 パママ アプロンルンパ the property does not hav	S Parcel of IP 9 Range e Lot, Square/Block, a	Land 15 EAST ST- und Subdivision Name	
2)		parate sheet giving descripti MBER OF ACRES or part		_	
3)	The reasons	for requesting the zoning c		. 0 -	
7		CENTIC! (1)	iater + seu	747	
€ 4)	DRAWN T ownership o	e ACT OF SALE/DEED O SCALE no smaller tha of all property proposed fi ning can be defined with ce	In $1'' = 100'$ showing toor a change in zoning	he location, measurem	ients, and
5)	If the petitioner(s) is/are a corporation, partnership or other entity, the petitioner must attach a COPY OF THE RESOLUTION AUTHORIZING THE PETITIONER TO SIGN and AUTHORIZING THE PETITION FOR ZONING. If a couple, both husband and wife must sign the petition.				
6)	which a cha afore describ	ng list of owners or authoringe of classification is recorded property be changed – HC-2	quested hereby petition	more of the area of the the zoning classification	ne land in on of the
	()	Existing classification)	(Prop	osed classification)	
S	ignature	Printed Name	Mailing Address	Phone #	% Land Owned
deven	ZAli	Edwin L. RAD	58445 PEOR	985 6477233	1001.
			\\\\\\\\\\\\\\\\\\\\\\\\\\\\\\\\\\\\\\		
			<u></u>	<u> </u>	
affi are resp peti zon that	xed above, all of the owners of pective signature tioners are the ing change is re they are duly of	undersigned authority, por full age and majority, you all that certain lot, piece res, and that they know owners of at least fifty per equested, and that their squalified to sign. SUBSCRIBED before me	who declare under oa , or parcel of land loo of their own person ercent of the area here signatures were execu-	th to me, NOTARY, cated as set forth bes al knowledge that the inabove described for ted freely and volunts.	that they ide their ne above which a arily and
			NOTARY PUBLICATION OF A	Haders.	U Page



Patricia Schwarz Core

Certified Louisiana Assessor

St. Tammany Parish Justice Center 701 North Columbia Street Covington, Louisiana 70433

CERTIFICATE OF OWNERSHIP AND ASSESSED VALUATION

I, the undersigned Assessor of the Parish of St. Tammany, State of Louisiana, do hereby certify that according to the assessment rolls maintained by the Assessor's Office, the following are the current owners of the following described property, to-wit:

2010 Tax Roll - Assessment Number 131-117-8326

OWNERS: K & A Holdings

114 Valiant Lane

Slidell, Louisiana 70458

PROPERTY DESCRIPTION:

2010 TAX ROLL

2.3299 ACS M/L in Sec 7 9 15 Inst No.914517 Inst No. 1279684

I do further certify that the assessed valuation of the above described tract is as follows:

2010 VALUATION:

Land

Improvements TOTAL ASSESSED VALUATION

In faith whereof, witness my official signature and the impress of my official seal, at

Covington, Louisiana this the 21st of June, 2011.

PATRICIA SCHWARZ CORE, CLA,CRB,CRS,GRI

Certified Louisiana Assessor

Covington (985) 809-8180 Slidell (985) 646-1990

Fax (985) 809-8190

Member International Association of Assessing Officers

E-mail: pcore@stassessor.org Website: stassessor.org

Assessor Patricia Schwarz Core, CLA St. Tammany Parish Property Owner's Parcel Report

NOTE: This HISTORICAL Data is For TAX YEAR: 2010

Parcel # 131-117-8326

Name K & A HOLDINGS

C/0

Addr 114 VALIANT LANE

City SLIDELL, LA 70458

Prior Owner RESO, EDWIN L

Phys Address 58445 PEARL ACRES ROAD

City Mills Parish Mills

Ward

Subdivision

X31 NON SUBDIV - DISTRICT 31

--COMMERCIAL--1

Total Assessed Value

Land

Est. City Est. Parish

Improvements

Estimated Tax



Value Description

Spcl 106

Fire Dist. 1 Parcel Fee

Marian Marian San Carlotte Company of the Company o

property description

2.3299 ACS M/L IN SEC 7 9 15 INST NO 914517 INST NO 1279684

K & A HOLDINGS, LLC AUTHORIZATION RESOLUTION

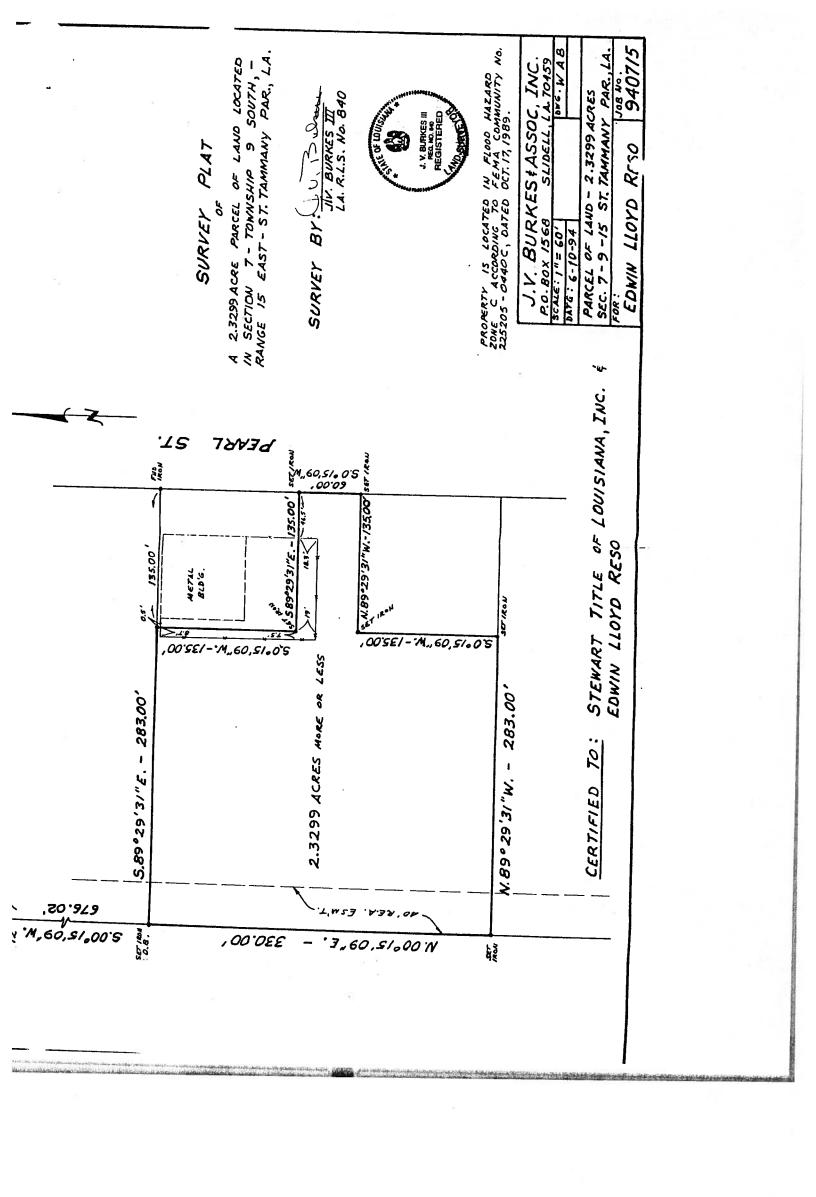
K & A Holdings, LLC is referred to in this document as "LLC". I, Edwin L. Reso, certify that I am the President or Designated Member of the above named LLC, organized under the laws of Louisiana, Federal Tax ID# of 72-149-3600, engaged in business under the trade name of K & A Holdings, LLC. Edwin L. Reso, is authorized to petition the City of Slidell, for Annexation of the property owned by LLC, located at 58445 Pearl Acres Road, into the City of Slidell.

Signed:

Edwin L. Reso, President

K & A Holdings, LLC

Date



CONTRIBUTION OF INTEREST IN EXCHANGE FOR LLC INTEREST

UNITED STATES OF

AMERICA

BY: EDWIN L. RESO

STATE OF LOUISIANA

TO: K & A HOLDINGS, L.L.C.

PARISH OF JEFFERSON

BE IT KNOWN on this 12th day of December, 2001

BEFORE ME, Irl R. Silverstein, the undersigned Notary Public, duly commissioned and qualified in the Parish and State aforesaid and in the presence of the undersigned competent witnesses.

PERSONALLY CAME AND APPEARED:

EDWIN L. RESO, a person of the full age of majority domiciled in the Parish of St. Tammany, State of Louisiana; AND

K & A HOLDINGS, L.L.C., a Louisiana Limited Liability Company domiciled in St. Tammany Parish, Louisiana, appearing through its manger, EDWIN L. RESO;

each of whom after being duly sworn by me did declare that they do by the presents make an exchange of property on the express terms and conditions hereinafter set forth as follows to wit:

For and in consideration of the transfer to him as hereinafter set forth EDWIN L. RESO does hereby grant, bargain, assign, set over, transfer and deliver with all legal warranties and with full substitution and subrogation in and to all the rights and actions of warranty which he has or may have against all preceding owners and vendors unto K & A HOLDINGS, L.L.C., the following described property to wit:

That portion of ground located in Sec.7, T9S, R15E, St. Tammany Parish, LA as more fully described on Exhibit "A" attached hereto and made a part hereof. Said property bearing Municipal No. 58445 Pearl Acres Rd., Slidell, LA

And now for and in consideration of the transfer to it as aforesaid, K & A HOLDINGS, L.L.C.. does hereby grant, bargain, assign, set over, transfer and deliver with all legal warranties and with full substitution and subrogation in and to all the rights and actions of warranty which it has or may have against all preceding owners and vendors unto EDWIN L. RESO, the following to wit:

The total membership interest in the capital and profits of K & A

.....

EXHIBIT "A"

PROPERTY DESCRIPTION:

THAT CERTAIN LOT OR PARCEL OF GROUND, together with all the buildings and improvements thereon and all the rights, ways, privileges, servitudes, appurtenances and advantages thereunto belonging or in anywise appertaining, situated in the PARISH OF ST. TAMMANY, State of Louisiana, in Section 7, Township 9 South, Range 15 East, being more fully described as follows:

From the Section corner common to Sections 1 and 12, Township 9 South, Range 14 East and Sections 6 and 7, Township 9 South, Range 15 East, go South 00 degrees 15 minutes 9 seconds West 676.02 feet (actual) South 00 degrees 01 minute, 40 seconds West 676.03 feet (title) to the point of beginning; thence continue South 00 degrees 15 minutes 09 seconds West 330.0 feet (actual) South 00 degrees 01 minutes 40 seconds West (title) to an iron rod; thence South 89 degrees 29 minutes 31 seconds East 283 feet (actual) South 89 degrees 43 minutes East (title) to an iron rod; thence North 0 degrees 15 minutes 09 seconds East 135.00 feet (actual) North 00 degrees 01 minutes 40 seconds East (title) to an iron rod; thence go South 89 degrees 29 minutes 31 seconds East 135 feet (actual) South 89 degrees 43 minutes East (title) to the Westerly right of way line of PEARL STREET; thence go North 0 degrees 15 minutes 9 seconds East 60.00 feet (actual) North 0 degrees 01 minute 40 seconds East (title) to an iron rod; thence North 89 degrees 43 minutes West (title) to an iron rod; thence North 89 degrees 43 minutes 09 seconds East (title) to an iron rod; thence North 89 degrees 29 minutes 31 seconds West a distance of 135.00 feet (actual) North 00 degrees 15 minutes 09 seconds East (title) to an iron rod; thence North 89 degrees 29 minutes 31 seconds West a distance of 263.00 feet (actual) North 89 degrees 29 minutes 31 seconds West a distance of 263.00 feet (actual) North 89 degrees 29 minutes 31 seconds West a distance of 263.00 feet (actual) North 89 degrees 29 minutes 31 seconds West a distance of 263.00 feet (actual) North 89 degrees 29 minutes 31 seconds West a distance of 263.00 feet (actual) North 89 degrees 29 minutes 31 seconds West a distance of 263.00 feet (actual) North 89 degrees 29 minutes 31 seconds West a distance of 263.00 feet (actual) North 89 degrees 29 minutes 31 seconds West a distance of 263.00 feet (actual) North 89 degrees 29 minutes 31 degrees 30 minutes 31 degrees 31 degrees 31 degrees 31 degrees 31 degr

Containing in all 2.3299 acres (more or less) actual 2.330 acres (title).

All in accordance with a plan of survey by J. V. Burkes & Associates, Inc., dated December $\frac{2J}{2}$, 1994, a copy of which is annexed hereto and made a part hereof.

Being the same property acquired by Edwin L. Reso from Joseph Bernard Taylor by an Act before Martha Baldwin, N.P., dated July 14, 1994, registered in CIN 914517.

HARITAL STATUS:

EDWIN L. RESO, a person of the full age of majority and a resident of the Parish of St. Tammany, State of Louisiana, who declared under oath to me, Notary, that he has been married but once and then MERRIE CLEMENT with whom he is presently living and residing and from whom he is separate in property pursuant to a Marriage Contract dated November 2, 1990 which is recorded in the Parish of St. Tammany in CIN ; his present mailing address is 114 Valiant Lane, Slidell, Louisiana 70458;

This contribution to K & A HOLDINGS, L.L.C. is made and mutually delivered and accepted by the parties hereto.

It is further agreed and understood that K & A HOLDINGS, L.LC., takes said property subject to the Collateral Mortgage dated Dec. 12, 2001 by Edwin L. Reso, and thereafter the properties exchanged and contributed herein are equal in value.

Further, it is understood and declared that the contribution of the partnership interest in exchange for the LLC membership interest is a tax free contribution of property under Section 721 of the Internal Revenue Code of 1986.

TO HAVE AND TO HOLD the above described properties unto said parties respectively the one exchange unto the other their accessors and assigns forever.

THUS DONE RENDERED AND SIGNED in Jefferson, Louisiana in present of the undersigned competent witnesses who unto sign their names together with said appearers and me, Notary, after reading of the whole.

WITNESSES:

K & A HOLDINGS, L.L.C.

FDWINI RESO

FDWINI RESO

IRL R. SILVERSTEIN, NOTARY PUBLIC

CASH SALE

UNITED STATES OF AMERICA

BY: CLORIA NORKO, WIFE OF/AND GEORGE JOSEPH BUISSON, JR.

STATE OF LOUISIANA

TO: EDWIN L. RESO

PARISH OF CRLEANS

BE IT KNOWN, that on this 6th day of March, 1992, BEFORE the undersigned Notary Public, and in the presence of the witnesses hereinafter named and undersigned;

PERSONALLY CAME AND APPEARED:

GLORIA NORKO. WIFE OF/AND GEORGE JOSEPH BUISSON. JR., both persons of the full age of majority and residents of the Parish of Jefferson, State of Louisiana, who declared that George Joseph Buisson, Jr. has been married twice, first to Verlina Hans from whom he was divorced in Orleans parish on January 7, 1972, and secondly to Gloria Norko Buisson with whom he is living and residing and who further declared that his Social Security No. is and Gloria Norko Buisson declared that she has been married twice, first to Rene Garcia from whom she was divorced in St. Bernard Parish on 7/2/71 and secondly to George Joseph Buisson, Jr. with whom she is living and residing and who further declared that her Social Security No.

(hereinafter called "Seller");

who declared that Seller does by these presents grant, bargain, sell, convey, transfer, assign, setover, abandon and deliver, with all legal warranties and with full substitution and subrogation in and to all the rights and actions of warranty which Seller has or may have against all preceding owners and vendors, unto

effwin L. RESO, a person of the full age of majority and resident of the Parish of Jefferson, State of Louisiana, who declared that he has been married but once and then to Merrie Clement Reso with whom he is living and residing and from whom he is separate in property by virtue of a Marriage Contract dated November 2, 1990 and recorded under Instrument No. 9049030 in the Jefferson Parish Mortgage records; and that his

(hereinafter called "Purchaser");

here present, accepting and purchasing for himself, his heirs, successors and assigns, and acknowledging due delivery and possession thereof, all and singular the following described property, to-wit:

ALL THAT CERTAIN LOT OR PARCEL OF LAND, together with all buildings and improvements thereon, situated in the PARISH OF ST. TAMMANY, STATE OF LOUISIANA, and being more fully described as follows, to-wit:

LOT 414, EDEN ISLES SUBDIVISION, UNIT FOUR, ST. TAMMNY PARISH, LOUISIANA.

Being the same property acquired by Seller from Etiennette Andrieu, wife of/and Leroy P. Broom on November 5, 1980, by act before Denise D. Lindsey, Notary Public, and recorded in the St. Tammany Parish Conveyance Records.

THIS ACT IS MADE AND ACCEPTED SUBJECT TO THE FOLLOWING:

 All matters arising out of the fact that canals or waterways forming a part of the property may be navigable waters.

- Any and all mineral rights which may exist in reference to the property.
- The rights of the St. Tammany Drainage District No. 2 to impose and collect an annual Drainage District Maintenance Tax on the property.
- 5. The restrictive covenants for Eden Isles Unit 4 which are recorded in COB 610, folio 248; COB 630, folio 179; COB 659, folio 180; COB 660, folio 353; COB 704, folio 407; COB 707, folio 28; COB 719, folio 454; COB 978, folio 413 of the Conveyance Records of St. Tammany Parish.
- 6. The restrictive covenants as shown on plan of subdivision recorded in Map File 1349-A.
- 7. The ten-foot servitude across the front of the lot as shown on plan of subdivision recorded in Map File 1349-A.
- 8. The waterway servitude across the rear of the lot as shown on plan of subdivision recorded in Map File 1349-A.
- 9. The ten-foot servitude across the front of the lot in favor of Central Louisiana Electric Company dated March 21, 1974 and recorded in COB 726, folio 814.
- 10. The lot is subject to the dedication of canals, waterways, and levees by Ernest M. Loeb, III & Associates dated January 3, 1969 and recorded in COB 521, folio 81. This act grants rights of ingress and egress for the purpose of maintaining the canals, waterways, and levees.
- 11. The sideline servitude along the sideline adjacent to Lot 413 as shown on plan of subdivision recorded in Map File 1349-A.

To have and to hold the above described property unto the said purchaser, his heirs, successors and assigns forever.

This sale is made and accepted for and in consideration of the price and sum of the price and sum of the price and sum of the said purchaser has well and truly paid, in ready and current money to the said Vendor who hereby acknowledges the receipt thereof and grants full acquittance and discharge therefor.

All State and City taxes up to and including the taxes due and exigible in 1991 are paid as per tax researches annexed. 1992 taxes have been prorated and payment is assumed by Purchaser.

By reference to the certificate of the Register of Conveyances and Recorder of Mortgages in and for the Parish of St. Tammany annexed hereto, it does not appear that said property has been heretofore alienated by the Seller or that it is subject to any encumbrance whatever.

The parties to this act are aware of the fact that the Mortgage, Conveyance and Paving Ordinance certificates herein referred to are open, being not yet dated or signed, and relieve and release me, Notary, from all responsibility and liability in connection therewith.

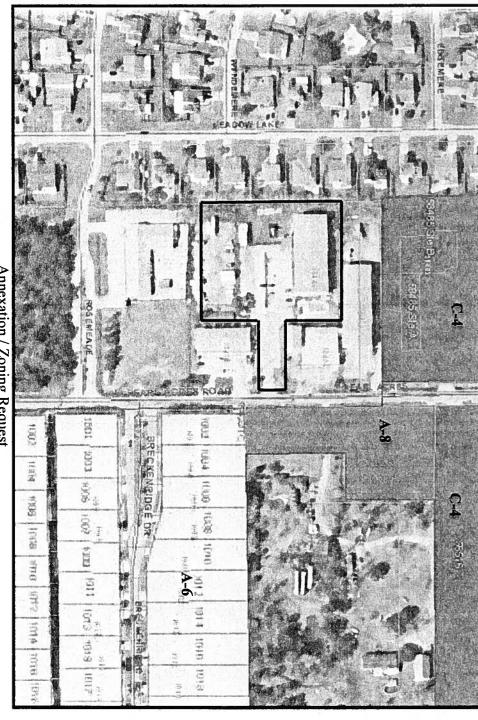
NOW COMES AND INTERVENES, Merrie Clement Reso, who joins in this act of purchase for the purpose of acknowledging that her husband, Edwin L. Reso, is purchasing the above described property with his separate and paraphernal funds, under his separate administration and control and that she has no interest of any nature or kind in the above described property, said property constituting the separate of her husband.

both competent witnesses, who hereunto sign their names with the said appearers, and me, Notary, after reading of the whole.

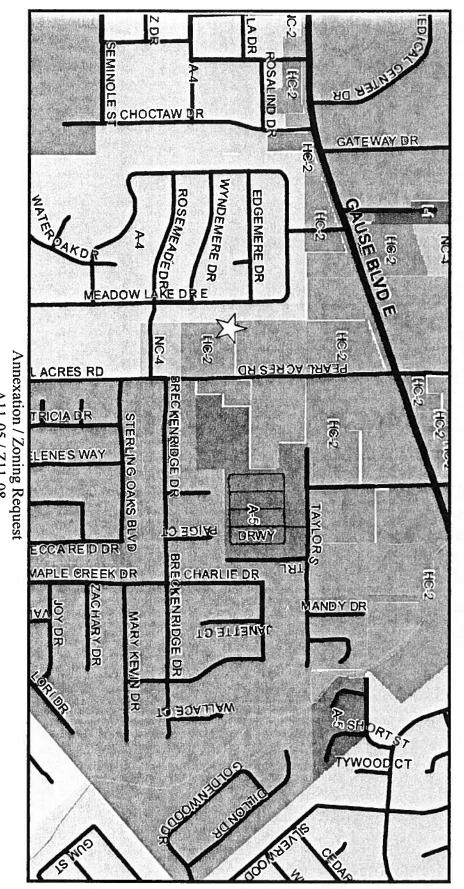
WITNESSES:

GEORGE JOSEPH BUISSON, JR.

INTERVENOR:



Annexation / Zoning Request
(boundaries approximate)
A11-05 / Z11-08
City of Slidell Adjacent Zoning Districts
2.3 acres



A11-05 / Z11-08
St. Tammany Parish Zoning District HC-2
2.3 acres

	1				
10) <u>6</u>				
	7 7				
1,3					t
<i>O</i>	02		45		
d,	٠ ک	1		£8	
0	676.				
S.00°/5′09′W.					
S		 			
SET IRON		S.89°29'3/			
			•		
				0.00	
ā		i	URVEY PL.	AT	
			OF	2	
` `			E PARCEL OF	LAND	LOCATED
8			7 - TOWNSHIP	9 5	OUTH, -
330.00			AST - ST. TAMN	IANY .	PAR., LA.
33	!		*		
- 1			× PV	2.0.	*
1		2.3299 A	r Br. Jlv. Bu	RKES	77
£.	7		LA. R.L.	S. No.	840
3	55				
0 0	.		. September 1	LE OF LOUIS	7000
N. 00°15'0	40 ' RE.A		and the state of t	6.0	W. S.
0	's		•	₩,	3
8	A		•	V. BURKES REG. NO. 840	S
3			RI RI	EGISTERE	D
Ti .				OSDAVE	of life
į	1	*	IS LOCATED IN	<i>5</i> / 000	,,, = , = ,
SET		·	CORDING TO FEM	1A CON	MUNITY NA
IRON	h	1.89°29'31-	AOC, DATED OCT.	17, 1989	
	1		BURKES	4550	C. INC.
		<u> </u>	0X 1568 SLI	DELL,	LA. 70459
			"= 60' -10-94		ONG. WAB
		-	L OF LAND - 2.3	2200 4	CRES
2	1	CERTIFI	-9-15 ST. TAM	IMANY	PAR IA
					JOB NO.
		<u> </u>	N LLOYD RE	30	9407/5

: